From: County Ordinances

To: Ordinances; County Ordinances
Cc: Darlene Christensen; Heidi Kurppe

Subject: RE: Hernando County Ordinance No. 2022-13 - Adopted on May 10, 2022

 Date:
 Thursday, May 12, 2022 11:01:25 AM

 Attachments:
 Hernando20220511 Ordinance2022 13 ack.pdf

Good morning,

Please find attached the acknowledgment letter of receipt of Hernando County Ordinance No. 2022-13, which was filed in this office on May 11, 2022.

Respectfully,

County Ordinances Florida Administrative Code and Register Room 701 The Capitol | Tallahassee, Florida (850)245-6208

From: Ordinances <ord@hernandoclerk.org> Sent: Wednesday, May 11, 2022 1:54 PM

To: County Ordinances < CountyOrdinances@dos.myflorida.com>

Cc: Darlene Christensen <dchristensen@hernandoclerk.org>; Heidi Kurppe <hkurppe@hernandoclerk.org>

Subject: Hernando County Ordinance No. 2022-13 - Adopted on May 10, 2022

EMAIL RECEIVED FROM EXTERNAL SOURCE

The attachments/links in this message have been scanned by Proofpoint.

Sender Full Name:	Heidi Kurppe
Sender Phone number:	352-754-4970
County Name:	Hernando
Ordinance Number:	2022-13

Thank You,

Heidi Kurppe

Administrative Services | Deputy Clerk

Office of Doug Chorvat Jr., Clerk of Circuit Court and Comptroller

Phone: (352)754-4970 | Email: ord@hernandoclerk.org

20 N Main Street, Brooksville, FL 34601

<u>Visit our Website</u> | <u>Facebook</u> | <u>Twitter</u> | <u>How are we doing?</u> | <u>Property Fraud Alert</u>



RON DESANTIS
Governor

LAUREL M. LEESecretary of State

May 16, 2022

Honorable Doug Chorvat, Jr. Hernando County Clerk's Office 20 North Main Street, Rm. 362 Brooksville, Florida 34601

Attention: Heidi Kurppe

Dear Honorable Doug Chorvat Jr.:

Pursuant to the provisions of Section 125.66, Florida Statutes, this will acknowledge receipt of your electronic copy of Hernando County Ordinance No. 2022-13, which was filed in this office on May 11, 2022.

Sincerely,

Anya Owens Program Administrator

ACO/mas

ORDINANCE NO. 2022 -]	3_
------------------------	----

AN ORDINANCE AMENDING THE 2040 HERNANDO COUNTY COMPREHENSIVE PLAN BY AMENDING SECTION B RELATING TO THE FUTURE LAND USE MAP AS AFFECTING 2.88 ACRES OF LAND GENERALLY LOCATED AT THE NORTH SIDE OF CORTEZ BOULEVARD, 860' WEST OF WESTWOOD AVENUE; PROVIDING FOR TRANSMITTAL OF ADOPTED CPAM-21-11 TO THE STATE LAND PLANNING AGENCY AND REVIEW AGENCIES; PROVIDING FOR APPLICABILITY; PROVIDING FOR SEVERABILITY; PROVIDING FOR CONFLICTING PROVISIONS; PROVIDING FOR FILING WITH THE DEPARTMENT OF STATE; AND PROVIDING FOR AN EFFECTIVE DATE.

WHEREAS, in 1985, the Florida Legislature adopted the Local Government Comprehensive Planning and Land Development Regulation Act (now known as the Community Planning Act), as set forth in Sections 163.3161 through 163.3215, Florida Statutes (the "Act"); and,

WHEREAS, on September 25, 2018, the Hernando County Board of County Commissioners ("BOCC") adopted the 2040 Hernando County Comprehensive Plan (Ordinance 2018-16), within which, are included goals, objectives, and strategies used to guide future growth; and,

WHEREAS, the instant request is for the BOCC to amend Section B of the 2040 Hernando County Comprehensive Plan relating to the Future Land Use Map (attached as Exhibit "A" hereto and incorporated herein by this reference) hereinafter referred to as CPAM-21-11; and,

WHEREAS, CPAM-21-11 is an amendment to the County's Future Land Use Map involving land that is 50 acres or less in size and which has been determined by the Hernando County Planning Department to constitute a "small scale development amendment" based upon the criteria set forth in Section 163.3187, Florida Statutes; and,

WHEREAS, small scale development amendments are exempt from state and regional review pursuant to Section 163.3187, Florida Statutes; and,

WHEREAS, the BOCC conducted a public hearing on May 10, 2022, in connection with the adoption of CPAM-21-11 as an amendment to the 2040 Hernando County Comprehensive Plan; and,

WHEREAS, upon enactment of this Ordinance, CPAM-21-11 will be transmitted as an adopted comprehensive plan amendment to the State Land Planning Agency and the other Review Agencies for filing.

NOW, THEREFORE, BE IT ORDAINED BY THE BOARD OF COUNTY COMMISSIONERS OF HERNANDO COUNTY, FLORIDA:

SECTION I. Recitals. The recitals set forth above are true and correct and incorporated herein by this reference.

SECTION II. Adopting CPAM-21-11. CPAM-21-11 (attached as Exhibit "A" hereto and incorporated herein by this reference) is hereby approved and adopted and the 2040 Hernando County Comprehensive Plan is amended accordingly, subject to the Effective Date provision (Section X) below.

SECTION III. Execution. The Chairman of the Hernando County Board of County Commissioners is hereby authorized to execute this Ordinance, and all related documents.

SECTION IV. Transmittal of Adopted CPAM-21-11 to State Land Planning Agency and Review Agencies. County staff shall transmit an executed copy of this Ordinance adopting CPAM-21-11 to the State Land Planning Agency and the other Review Agencies within ten (10) days of adoption hereof pursuant to Section 163.3184, Florida Statutes.

SECTION V. Publication. This Ordinance shall be published as required by law.

SECTION VI. Applicability. This Ordinance shall be applicable throughout the unincorporated area of Hernando County.

SECTION VII. Severability. It is declared to be the intent of the Board of County Commissioners that if any section, subsection, clause, sentence, phrase, or provision of this Ordinance is for any reason held unconstitutional or invalid, the invalidity thereof shall not affect the validity of the remaining portions of this Ordinance.

SECTION VIII. Conflicting Provisions. Special acts of the Florida Legislature applicable only to unincorporated areas of Hernando County, Hernando County ordinances, County resolutions, or parts thereof, in conflict with this Ordinance are hereby superseded by this Ordinance to the extent of such conflict except for ordinances concerning either adoption or amendment of the Comprehensive Plan, pursuant to Chapter 163, Part II, Florida Statutes.

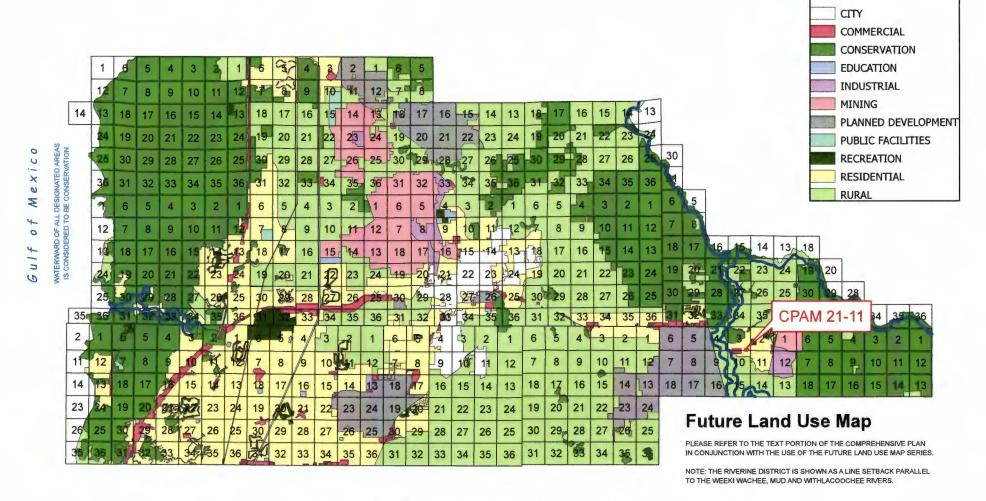
SECTION IX. Filing with the Department of State. The clerk shall be and is hereby directed forthwith to send a certified copy of this Ordinance, or electronically transmit this Ordinance by email, to the Bureau of Administrative Code, Department of State, R.A. Gray Building, Room 101, 500 South Bronough Street, Tallahassee, Florida 32399-0250.

SECTION X. Effective Date. This Ordinance shall take effect upon filing with the Florida Secretary of State; however, the adopted amendment (CPAM-21-11) shall take effect and be considered an amendment to the 2040 Hernando County Comprehensive Plan, if the amendment is not timely challenged, 31 days after the State Land Planning Agency notifies the local government that the plan amendment package is complete or as otherwise provided in Sections 163.3184 and 163.3187, Florida Statutes. If timely challenged, this amendment shall become effective on the date the State Land Planning Agency or the Administration Commission enters a final order determining this adopted amendment to be in compliance. No development orders, development permits, or land uses dependent on this amendment may be issued or

commence before it has become effective. If a final order of noncompliance is issued by the Administration Commission, this amendment may nevertheless be made effective by adoption of a resolution affirming its effective status, a copy of which resolution shall be sent to the State Land Planning Agency. BE IT ORDAINED BY THE BOARD OF COUNTY COMMISSIONERS OF HERNANDO COUNTY, FLORIDA, ADOPTED IN REGULAR SESSION THIS 10th DAY OF MAY 2022. **BOARD OF COUNTY COMMISSIONERS** HERNANDQ COUNTY, FLORIDA CHAIRMA APPROVED AS TO FORM AND LEGAL SUFFICIENCY

Hernando County Comprehensive Plan Map

Proposed Future Land Use CPAM 21-11 Version Date 06/08/2021







Date of mapping: 02/03/2022



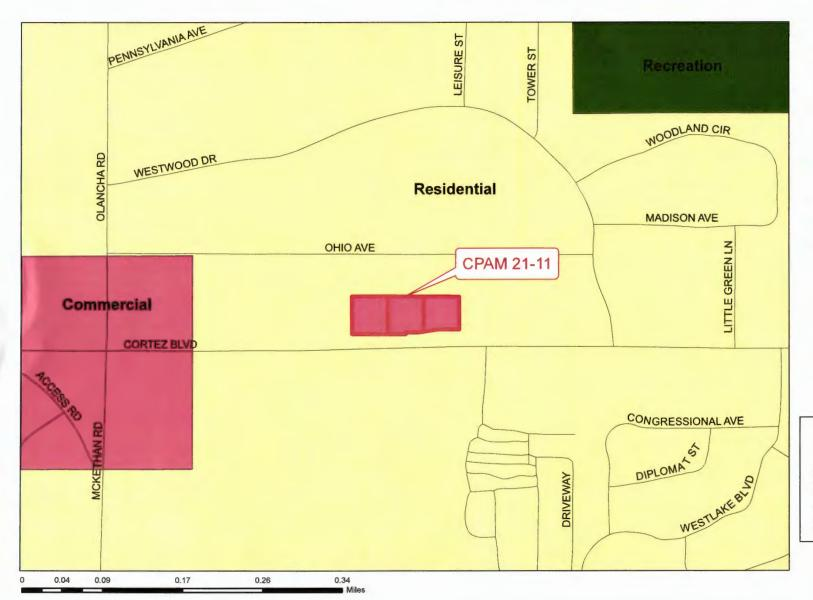
CPAM 21-11


FLU

FLU Riverine District
Regional Commercial

Hernando County Comprehensive Plan Map

Proposed Future Land Use CPAM 21-11 Version Date: 06/08/2021





Future Land Use Map

PLEASE REFER TO THE TEXT PORTION OF THE COMPREHENSIVE PLAN IN CONJUNCTION WITH THE USE OF THE FUTURE LAND USE MAP SERIES.

NOTE: THE RIVERINE DISTRICT IS SHOWN AS A LINE SETBACK PARALLEL TO THE WEEKI WACHEE, MUD AND WITHLACOOCHEE RIVERS.



